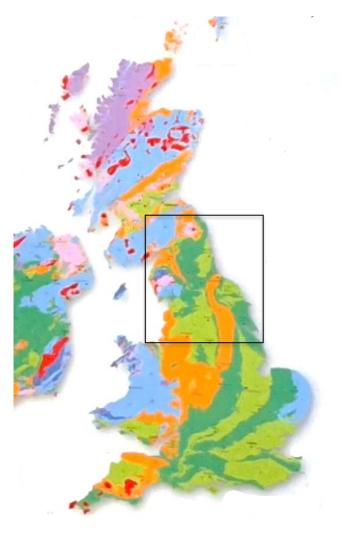
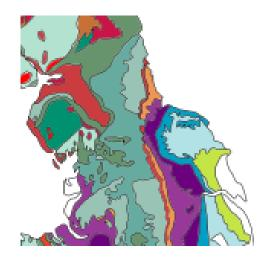
Geological Sights! North of England

Harrow and Hillingdon Geological Society





North of England





Peak District - Calton Hill Quarry, Derbyshire 2007

Mam Tor Landslide. Bowland Shale Formation slips repeatedly over the underlying Dinantian Limestones. The road is now permanently closed.



Peak District – Castleton, Derbyshire 1995



Chatsworth Grit, Namurian

Peak District - Tegg's Nose Quarry, Cheshire 2007



Great Douk Cave, Ingleborough, Yorkshire Dales 2011

Limestone pavement above Malham Cove



Periglacial perched block of Silurian grit over Carboniferous Limestone

Carboniferous crinoids

Ingleborough, Yorkshire Dales 2011

Beever's Engine Shaft

The flue leading to the chimney, which was restored 1966-1971. Lead fume condensate was washed from the flue walls as an additional source of lead.

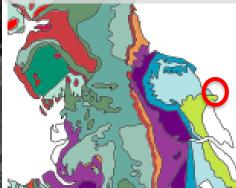


Grassington Moor lead mining area, Yorkshire Dales 2011


Heavily faulted Middle and Upper Jurassic sediments



Monk Hole, Selwicks Bay, Flamborough Head, Flamborough Chalk Formation.



Cayton Bay, Scarborough 2015



Opened in 1829, Rotunda Museum of local natural and social history

Inset; Pterosaur bone, Mid-Jurassic, found on Scarborough coast.



Scarborough Rotunda 2015

Timley Knott. Interbedded limestone & mudstone of Dent Group, Windermere Supergroup. (Ordovician-Ashgill)

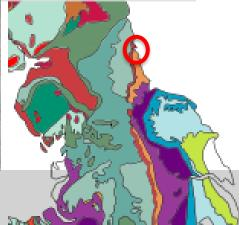
Coniston, Cumbria 1991

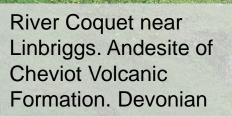


Tyne & Wear, County Durham 1991

Trow Point. Limestone & dolostone of Raisby & Roker Formations, Zechstein Group, Permian

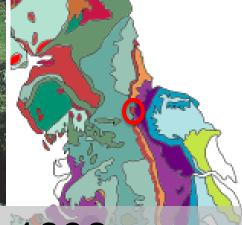
Inset; Claxheugh Rock, Ryhope & Ford Formation limestones, Zechstein Group, Permian







Buckham's Walls Burn. Andesite, Silurian



The Cheviot, Northumberland 1996